

DECLARATION OF COVENANTS

Original Declaration 11/09/2000



RK 1358 PG 018-029



MISC

2000 15249

RICHARO N TAKECHI REGISTER OF DEEDS DOUGLAS COUNTY, NE

00 NOV -9 AM 10: 4 I

After recording, please return to:

James F. Kasher

CROKER, HUCK, KASHER, DeWITT, ANDERSON & GONDERINGER, P.C.

2120 South 72nd Street, Suite 1250 Omaha, NE 68124

/138147

FEE 1 50 03 - 34472

FEE 1 7 60 03 - 34472

BKP C/O COMP/ND

SCAN 2 FV S/T

DECLARATION OF COVENANTS, CONDITIONS AND RESTRICTIONS FOR LOTS 73 THROUGH 229, INCLUSIVE, AND OUTLOTS 5 THROUGH 12, INCLUSIVE, SADDLEBROOK, A SUBDIVISION AS SURVEYED, PLATTED, AND RECORDED IN DOUGLAS COUNTY, NEBRASKA

THIS DECLARATION is made on the date hereinafter set forth by SADDLEBROOK PROPERTIES, LLC, a Nebraska limited liability company, hereinafter referred to as "Declarant", and those other signatories hereto who join in this Declaration and all of the actions taken by the Declarant herein by their signatures below.

WITNESSETH:

WHEREAS, Declarant is the owner of certain real estate hereinafter referred to as the "Properties" in the County of Douglas, State of Nebraska, described as follows:

Lots 73 through 229, inclusive, and Outlots 5 through 12, inclusive, Saddlebrook, a subdivision as surveyed, platted, and recorded in Douglas County, Nebraska; and

WHEREAS, Declarant is desirous of providing easements, restrictions, covenants and conditions for the use of the Properties for the purpose of protecting the value and desirability of said property.

NOW THEREFORE, Declarant hereby declares that all of the Properties shall be held, sold and conveyed subject to the following easements, restrictions, covenants and conditions which are for the purpose of protecting the value and desirability of, and which shall run with the real property above described and shall be binding on all parties having any right, title or interest in the Properties or any part thereof, their heirs, successors and assigns, and shall inure to the

benefit of each owner thereof for a period of twenty-five (25) years from the date of filing this Declaration, at which time this Declaration shall be automatically extended for successive periods of ten (10) years, unless terminated by written agreement of two-thirds (2/3) majority of the then owners of the Lots, said agreement to be executed and recorded in the manner provided by law for conveyance of real estate in the State of Nebraska. This Declaration may be amended by the Declarant, or any person, firm, corporation, partnership or entity designated in writing by the Declarant, in any manner it shall determine in its full and absolute discretion for a period of seven (7) years from the date hereof. Any Amendment must be recorded. The terms and provisions of Articles II and III herein, dealing with the structure and activities of the Association, shall not become effective until directed in writing by the Declarant or at the end of eight (8) years from the date hereof, whichever shall first occur.

ARTICLE I.

DEFINITIONS

- <u>Section 1.</u> "Association" shall mean and refer to the Saddlebrook Homeowners Association, its successors and assigns.
- <u>Section 2.</u> "By-Laws" shall mean the By-Laws adopted by the Association as they may exist as amended from time to time.
- Section 3. "Committee" shall mean and refer to an architectural control committee composed of three (3) or more representatives appointed by the Declarant or a majority of the owners, as provided in Article IV hereof.
- Section 4. "Common Facilities" may include parks (public or otherwise); dedicated and non-dedicated roads, paths, ways and green areas; signs; the Outlots and entrances for the Properties; the Outlots and common entrances for Saddlebrook, the subdivision of which the Properties are a part. It is specifically understood that the Association obligates itself for certain maintenance of the landscaped median located in the right of way at the common entryway to Saddlebrook, along with Villas of Saddlebrook Homeowners Association, as more particularly set forth herein.
- Section 5. "Declarant" shall mean and refer to Saddlebrook Properties, LLC, a Nebraska limited liability company, and its successors and assigns, if such successors or assigns should acquire more than one undeveloped Lot from the Declarant for the purpose of development.
- <u>Section 6.</u> "Lot" shall mean and refer to any platted lot shown upon any recorded subdivision map of any part of the Properties with the exception of any park area and the Outlots, and includes any improvements now or hereafter appurtenant to that real estate.
- Section 7. "Outlot" shall mean and refer to Outlots 6 through 11, inclusive, Saddlebrook, which shall be utilized and maintained for the general use and purposes of the Owners, their families and invitees, as streets, green areas, paths and sidewalks for ingress, egress and other normal or related activities. In addition, "Outlot" shall refer to the landscaped median located in the right of way at the common entry to Saddlebrook, insofar as the maintenance of the entrance monument thereon, which maintenance expense shall be shared with

Villas of Saddlebrook Homeowners Association as more particularly set forth herein. The use and purpose of the Outlots to be owned and maintained by the Association, or to be co-maintained by the Association along with Villas of Saddlebrook Homeowners Association, are as follows:

- Outlot 6: Common facilities for path, sidewalk and/or green area.
- Outlot 7: Common facilities for path, sidewalk and/or green area.
- Outlot 8: Common facilities for path, sidewalk and/or green area.
- Outlot 9: Common facilities for path, sidewalk and/or green area.
- Outlot 10: Common facilities for path, sidewalk and/or green area.
- Outlot 11: Common facilities for path, sidewalk and/or green area.

Section 8. "Owner" shall mean and refer to the record owner, whether one or more persons or entities, of a fee simple title to any lot which is a part of the Properties, including contract purchasers, but excluding those having such interest merely as security for the performance of an obligation.

Section 9. "Properties" shall mean and refer to those lots described in the foregoing "WHEREAS" clause, and such additions thereto as may hereafter be made subject to these Declarations.

ARTICLE II.

MEMBERSHIP AND VOTING RIGHTS

Section 1. Every owner of a Lot which is subject to assessment by the Association, as provided for in Article III hereof, shall be a member of the Association. Membership shall be appurtenant to and may not be separated from ownership of any Lot which is subject to assessment. Membership of any Owner shall terminate upon conveyance of the interest of such person in a Lot to a new Owner.

<u>Section 2.</u> The Association shall have two classes of voting membership consisting of the following:

<u>Class A.</u> Class A members shall be all Owners with the exception of the Declarant and shall be entitled to one vote for each lot owned. When more than one person owns an interest in any Lot, all such persons shall be members. The vote for such Lot shall be exercised as they among themselves determine, but in no event shall more than one vote be cast with respect to any Lot.

<u>Class B.</u> Class B member(s) shall be the Declarant and shall be entitled to three (3) votes for each Lot owned. The Class B membership shall cease and be converted to Class A membership on the happening of any of the following events, whichever occurs earlier:

- a. When the total votes outstanding in the Class A membership equal eighty percent (80%) of the total votes outstanding for both classes of membership, or
- b. Ten (10) years after the date of filing of this Declaration, or
 - c. The written direction of Declarant.

ARTICLE III.

COVENANT FOR ASSESSMENTS

Section 1. Creation of the Lien and Personal Obligation of Assessments. The Declarant, for each lot owned within the Properties, hereby covenants, and each Owner of any Lot by acceptance of an instrument of conveyance thereof, whether by deed, lease, land contract or otherwise, and whether or not it shall be so expressed in such instrument of conveyance, is deemed to covenant and agrees to pay to the Association: (1) annual assessments or charges, and (2) special assessments for capital improvements, such assessments to be established and collected as hereinafter provided. The annual and special assessments, together with interest from the due date at the rate of twelve percent (12%) per annum, and such reasonable late fees as shall be set by the Board of Directors from time to time, shall be a charge on the land and shall be a continuing lien upon the property against which each such assessment is made. Each such assessment, together with interest and late fees, shall also be the personal obligation of the personal obligation for delinquent assessments shall not pass to an Owner's successors in title unless expressly assumed by them.

Section 2. Purpose of Assessments. The Assessments levied by the Association shall be used exclusively to promote the residential and recreational purposes, health, safety and welfare of the Owners and their respective licensees and invitees and for the improvement and maintenance of the Common Facilities. The annual assessments may be used, among other things, to pay the costs of operating and maintaining the Common Facilities; general public liability and hazard insurance, director's liability insurance, workman's compensation insurance, and other appropriate types of insurance; upkeep and maintenance of the park areas; landscaping and landscaping maintenance; wages; payroll taxes, license and permit fees; security; professional services; repairs; replacement; maintenance supplies; and such other items as may be determined by the Board of Directors for the promotion of the purposes of the Association.

Section 3. Obligations of Association. The Association will assume the obligation to maintain the signage for the common entryway to the Properties, in generally good and neat condition, jointly with Villas of Saddlebrook Homeowners Association. The Association's share of said entryway monument maintenance expenses will be determined and divided between the Association and Villas of Saddlebrook Homeowners Association pro rata on the basis of the number of residential lots in the two Homeowners Associations. The Association will maintain the paving and sidewalks in the Outlots in good and satisfactory condition and will make all necessary repairs and replacements as needed. The obligations stated in this paragraph are not

intended to limit the powers and rights of the Association with respect to the performance of any other functions which may be suitable or desirable hereunder.

Section 4. Determination of Amount of Annual Assessments and Time for Making Such Determination. At least fifty (50) days before the beginning of the Association's fiscal year, the Board of Directors shall adopt an annual budget by estimating the amount of money necessary to make payment of all estimated expenses growing out of or connected with those items described in Section 2 for the purpose of assessments. Within thirty (30) days after making the budget, the Board of Directors shall provide a summary of the budget to all Owners and shall set a date for the annual meeting of the members at which the ratification of the budget shall be considered and voted on. In the event the proposed budget is rejected at the annual meeting, the annual budget last ratified by the Owners shall be continued until such time as the Owners ratify a subsequent budget proposed by the Board of Directors. Promptly upon ratification of the budget for the ensuing year, the Board of Directors shall determine the amount of the annual assessment to be levied against each Lot and shall give written notice to each Owner of the amount of the annual assessment. The omission or failure to fix the assessment or deliver or mail a statement for any period shall not be deemed a waiver, modification or release of Owners to pay the same. In determining the amount of the annual assessment to be paid by the Owners, consideration shall be given to all sources of income of the Association other than the annual assessments. As long as there is a Class B membership, the procedure for budgets, annual assessments and special assessments as described herein may be waived in the discretion of the Declarant, and, in that event, the Declarant shall determine the amount of any assessments to be levied against the Lots and shall make all decisions regarding the operation and maintenance of the common entrance and the Outlots.

Section 5. Special Assessments. In addition to the annual assessments authorized above, the Association may levy, in any assessment year, a special assessment applicable to that year only, for the purpose of defraying, in whole or in part, the cost of any construction, reconstruction, repair or replacement of a capital improvement upon the Common Facilities, including fixtures and personal property related thereto, or the amount by which the Board of Directors estimate that actual costs, expenses and liabilities of the Association, will exceed those budgeted for the fiscal year, provided that any assessment shall have the assent of two-thirds (2/3) of the votes of the members who are voting in person or by proxy at a meeting duly called for this purpose.

Section 6. <u>Uniform Rate of Assessment</u>. Both annual and special assessments must be fixed at a uniform rate for all Lots.

Section 7. Date of Commencement of Annual Assessment: Due Dates. The annual assessments provided for herein shall commence as to all Lots at such time and in such amount as may be determined by the Board of Directors. Thereafter, the Board of Directors shall fix the amount of the annual assessment in the manner provided in Section 3 and the assessment year shall be deemed to begin on January 1 of one year and end on December 31 of the same year. Assessments may be collected on whatever basis is deemed to be reasonable by the Board of Directors, but in no event less often than annually. The Association shall, upon demand, and for a reasonable charge, furnish a certificate signed by an officer of the Association setting forth whether the assessments on a specified Lot have been paid. A properly executed certificate of the Association as to the status of assessments on a Lot is binding upon the Association as of the date of its issuance.

Section 8. Effect of Non-Payment of Assessments: Remedies of the Association. Any assessment, or part thereof, not paid within ten (10) days after the due date shall also bear interest from the due date at the annual rate of twelve percent (12%) per annum. The Association may bring an action at law against the Owner personally obligated to pay any delinquent assessment, or may foreclose the lien against the Owner's Lot in the same manner as mortgages or other liens against real property are enforceable in the State of Nebraska at the time such lien arises. No Owner may waive or otherwise escape liability for the assessments provided for herein by abandonment of the Owner's Lot.

Section 9. Subordination of the Lien to Mortgages. The lien of the assessments provided for herein shall be subordinate to the lien of any first mortgage. Sale or transfer of any Lot shall not affect the assessment lien. However, the sale or transfer of any Lot pursuant to mortgage foreclosure or any proceeding in lieu thereof, shall extinguish the lien of such assessment as to payments which become due prior to such sale or transfer. No sale or transfer shall release such Lot from liability for any assessments thereafter becoming due or from the lien thereof.

ARTICLE IV.

ARCHITECTURAL CONTROL

Section 1. No dwelling; building; fence, other than fences constructed by Declarant; wall; pathway; driveway; patio; patio cover or enclosure; deck; rock garden; treehouse; swimming pool; tennis court; dog house; flag pole; solar heating or cooling collecting panels, device or equipment; satellite receiving dish (18 inches or less in diameter); or other external improvement, above or below the surface of the ground (herein all referred to as any "Improvement") shall be constructed, erected, placed, planted, altered or changed in any manner (including color), or otherwise maintained or permitted to remain on any Lot, nor shall any grading, excavation, or tree removal be commenced without express prior written approval of the Declarant. Any dog runs must be fully enclosed with fences in the rear yard only and with prior written approval of the Declarant.

Section 2. The Declarant shall consider general appearance, exterior color or colors, architectural character, harmony of external design and location in relation to surroundings, topography, location within the Lot boundary lines, quality of construction, size and suitability for residential purposes as part of its review procedure. Only exterior colors of certain earthtone hues will be acceptable. In this regard, Declarant intends that the Lots shall form a developed residential community with homes constructed of high quality materials consistent with this Declaration. The

Declarant specifically reserves the right to deny permission to construct or place any of the Improvements which it determines will not conform to the general character, plan and outline for the development of the Lots.

- Section 3. Documents submitted for approval shall be clear, concise, complete, consistent and legible. All drawings shall be to scale. Samples of materials to be included in the Improvement may be required of the applicant at the discretion of the Declarant. Each applicant shall submit to the Declarant the following documents, materials, designs and/or plans (herein collectively referred to as the "plans").
 - a. Site plan indicating specific improvement and indicating Lot number, street address, grading, location of the structure proposed for the Lot, surface drainage and sidewalks.
 - b. Complete construction plans, including but not limited to, basement and upper floor plans, floor areas of each level, wall sections, stair and fireplace sections, exterior elevations clearly indicating flues or chimneys, type and extent of siding, roofing, other faces and/or veneer materials, exterior color or colors and landscaping plans.
 - c. Concurrent with submission of the plans, Owner shall notify the Declarant of the Owner's mailing address.
- Section 4. Written notice of any approval of a proposed Improvement shall be mailed to the owner at the address specified by the owner upon submission of the plans or hand delivered. Such notice shall be mailed or delivered within thirty (30) days after the date of submission of the plans. If written notice of approval is not mailed or delivered within such period, the proposed Improvement shall be deemed refused by the Declarant.
- Section 5. After January 1, 2008, or at such earlier date as may be directed in writing by the Declarant, all privileges, rights, powers and authority under this Article shall be exercised by and vested in a Committee to be selected by the Association. If such a Committee has not been selected at that time or at any later time, the requirements of this Article shall not be applicable during the period when such Committee is not operating.

ARTICLE V.

GENERAL RESTRICTIONS

- Section 1. Residential Purposes Only. Each Lot shall be used exclusively for single-family residential purposes, except for such Lots or parts thereof as may hereafter be conveyed or dedicated by Declarant, or its successors or assigns, for use in connection with a Common Facility, or as a church, school, park, or for other non-profit use. Provided, however, this prohibition shall not apply:
 - a. To any building or structure that is to be used exclusively by a public utility company in connection with the furnishing of public utility services to the Properties; or

b. To any portion of a building used by Declarant, its licensees or assigns, for a manager's office or a sales office.

Section 2. Fences, Etc. No fence shall be erected or permitted to remain in front of the minimum building setback line applicable to any Lot on the Properties. No hedges or mass planted shrubs shall be permitted more than ten (10) feet in front of the front building line. No fences or walls shall exceed a height of six (6) feet. The standard fence for any outside perimeter lot line of any Lot shall be six (6) feet tall natural wood cedar board on board, but, in any event, any fence and the location thereof must still be approved by the Declarant as provided in Article IV. All produce or vegetable gardens shall be maintained only in rear yards. No external television or radio antenna or satellite receiving dish (except as provided for miniature dishes under Article IV) shall hereafter be erected on or about any of the building sites or Lots within the Properties. No clothesline or clothes hangers may be constructed or used unless completely concealed within enclosed patio areas. No swimming pool shall be permitted which extends more than one (1) foot above ground level. No storage shed or playhouse of any kind shall be permitted on any Lot.

Section 3. Temporary Structure. No trailer, basement, tent, shack, garage, barn or other outbuilding shall at any time be used for human habitation, temporarily or permanently, nor shall any structure of a temporary character be used for human habitation. Provided, however, nothing contained herein shall restrict Declarant or its assigns from locating, constructing or moving a temporary real estate and/or construction office on any building site in the Properties to be used during the period of construction on and sale of the Lots within the Properties. Declarant or its assigns may also erect and maintain model homes for sales purposes, and rental and lease purposes, and may operate such office or offices therein for so long as it deems necessary for the purpose of selling, renting or leasing the Properties.

Section 4. Livestock and Poultry Prohibited. No stable or other shelter for any animal, livestock, fowl or poultry shall be erected, altered, placed or permitted to remain on any Lot except that a doghouse shall be permitted provided the construction plans and specifications and the location of the proposed structure have first been approved in writing by the Declarant or the Committee. Dog runs and dog houses shall be placed at the rear of the building, concealed from public view. No animals, livestock, fowl or poultry of any kind shall be raised, bred or kept on any Lot, except that no more than two dogs, cats or other household pets maintained within the dwellings may be kept, provided that they are not kept, bred or maintained for any commercial purposes.

Section 5. Billboards and Nuisances Prohibited. No sign, picture, banner, poster or other object of any kind shall be erected, placed, displayed to the public view, or permitted to remain on any Lot except one (1) sign per Lot consisting of not more than six (6) square feet advertising a lot as "For Sale"; nor shall the premises be used in any way for any purpose which may endanger the health or unreasonably disturb the owner or owners of any Lot or any resident thereof. Further, no business activities of any kind whatsoever shall be conducted on any Lot. Provided, however, the foregoing paragraph shall not apply to the business activities, signs and billboards or the construction and maintenance of buildings, if any, by Declarant, their agents or assigns, during the construction and sale of the Lots.

Section 6. Noxious Activity. No noxious or offensive activity shall occur on the Properties, nor shall any trash, ashes or other refuse be thrown, placed or dumped upon any vacant building site, nor shall anything ever be done which may be or become an annoyance or nuisance to the neighborhood. Any exterior lighting installed on any Lot shall either be indirect or of such controlled focus and intensity as not to disturb the residence of any adjacent property.

Section 7. Trash Incinerators. No incinerator or trash burner shall be permitted on any Lot unless the same is incorporated into the dwelling and not exposed to view from the outside of the dwelling. No garbage, trash can, container or fuel tank shall be permitted to remain outside of any dwelling, except for pick-up purposes. During the period of construction, however, there may be occasions when it will be necessary to use temporary propane tanks until gas has been installed in the subdivision, and the temporary installation of these propane tanks is specifically allowed. No garden, lawn or maintenance equipment of any kind whatsoever shall be stored or permitted to remain outside of any dwelling except when in actual use unless completely screened from view from every street and from all other Lots in the Properties. No garbage, refuse, rubbish or cutting shall be deposited on any street, road or Lot.

Section 8. General Building Restrictions. All Lots within the Properties shall be used only for detached single family residences, and no more than one single family dwelling with garage attached shall be erected, altered, placed or permitted to remain on any one of said Lots. All telephone, electric power or other utility service from property line to the residences shall be underground. A dwelling on which construction has begun must be completed within one (1) year from the date the foundation was dug for said dwelling. No excavation dirt shall be spread across any Lot in such a fashion as to materially change the contour or drainage of any Lot. No dwelling shall exceed two and one-half (2 ½) stories in height excluding the basement or walk-out level. All homes constructed on said Lots must have at least two-car garages. All exposed foundations of each improved Lot facing the public or private street (front) shall be faced with brick, stone or a comparable substance approved by Declarant, and all other foundations shall be painted to harmonize with the exterior of the building.

Section 9. Maintenance of Vegetation and Equipment. Any exterior air conditioning condenser unit shall be placed in the rear yard or any side yards. No grass, weeds or other vegetation will be grown or otherwise permitted to commence or continue, and no dangerous, diseased or otherwise objectionable shrubs or trees will be maintained on any Lot so as to constitute an actual or potential public nuisance, create a hazard or undesirable proliferation, or detract from a neat and trim appearance. Vacant Lots shall not be used for dumping of earth or any waste materials, and no vegetation on vacant Lots shall be allowed to reach a height in excess of twenty-four (24) inches.

Section 10. Vehicles, Trailers and Equipment. No repair of any boats, automobiles, motorcycles, trucks, campers or similar vehicles requiring a continuous time period in excess of forty-eight (48) hours shall be permitted on any Lot at any time; nor shall vehicles offensive to the neighborhood be visibly stored, parked or abandoned on any Lot. No unused building material, junk or rubbish shall be left exposed on the Lot except during actual building operations, and then only in as neat and inconspicuous a manner as possible. No boat, camper, trailer, auto-drawn or mounted trailer of any kind, mobile home, truck, aircraft, camper truck or similar chattel shall be maintained or stored on any part of a Lot (other than in an enclosed structure) for more than twenty (20) days within a calendar year. No motor vehicle may be

parked or stored outside on any Lot, except vehicles driven on a regular basis by the occupants of the dwelling located on such Lot. No grading or excavating equipment, tractors or semi-tractors/trailers shall be stored, parked, kept or maintained in any yards, driveways or streets. However, this Section 10 shall not apply to trucks, tractors or commercial vehicles which are necessary for the construction of residential dwellings during their period of construction.

Section 11. Telephone Installation. In the event ninety percent (90%) of all Lots within the Subdivision are not improved within five (5) years after the date on which Qwest Corporation. files notice that it has completed installation of telephone lines to all of the Lots covered by these Covenants in the Subdivision (herein the "Subdivision Improvement Date"), then Qwest Corporation may impose a connection charge on each unimproved Lot in the amount of Four Hundred Fifty Dollars (\$450.00). A Lot shall be considered as unimproved if construction of a permanent structure has not commenced on a Lot. Construction shall be considered as having commenced if a footing inspection has been requested on the Lot in question by officials of the City or other appropriate governmental authority. The connection charge described herein shall be void and nonassessable in the event construction shall have commenced on at least ninety percent (90%) of the Lots subject to these covenants within five (5) years from the date Qwest Corporation. files the above-described notice. Should such charge be implemented by Owest Corporation and remain unpaid, then such charge may draw interest at the rate of ten percent (10%) per annum commencing after the expiration of sixty (60) days from the time all of the following events shall have occurred: (1) the Subdivision Improvement Date, and (2) Owest Corporation sends each owner of record a written statement or billing for Four Hundred Fifty Dollars (\$450.00) for each unimproved Lot.

Section 12. Tree Maintenance. The Association is granted an easement over a fifteen (15) foot strip of property along that portion of each lot which adjoins either public streets or the Outlots for the purpose of maintaining, moving, replacing, removing, trimming, servicing, feeding and otherwise dealing with any trees which have been planted within the described easement area. Any trees within such area will be the property of the owner of the subject lot, but the Association will have the continuing and absolute right to work and deal with said trees as described above. No owner or designee of any owner shall take any action with respect to any of the trees in the described easement area without the prior written consent of the Association. The Association will use its best effort not to unduly interfere with any Lot in the exercise of its rights under this easement and will return any damaged or disturbed area to the same condition as existed before the subject activity.

ARTICLE VI.

GENERAL PROVISIONS

Section 1. Enforcement. The Declarant, or any Owner, shall have the right to enforce by any proceeding at law or in equity all restrictions, conditions, covenants, reservations, liens and charges now or hereafter imposed by the provisions of this Declaration. Failure by the Declarant or by any Owner to enforce any covenants or restrictions herein contained shall in no event be deemed a waiver of the right to do so thereafter.

Section 2. Severability. Invalidation of any one of these covenants or restrictions by judgment or court order shall in no way affect any other provisions which shall remain in full

force and effect.

Section 3. <u>Amendment.</u> The covenants and restrictions of this Declaration shall run with and bind the land, for a term of twenty-five (25) years from the date this Declaration is recorded after which time they shall be automatically extended for successive periods of ten (10) years. This Declaration may be amended at any time by an instrument signed by Declarant. Any amendment must be recorded.

Section 4. Conveyance of Outlots. The Declarant will convey the Outlots to the Association at such time as the Class B membership in the Association shall cease, or at such earlier time as the Declarant may determine, in its sole discretion. Easements shall be granted by the Declarant over the Outlots to accommodate sanitary and storm sewers and other public utilities to serve the Properties.

Section 5. Rules and Regulations. The Board of Directors shall have the right to promulgate rules and regulations for the use of the Common Facilities which may be enforced in the manner provided in the By-Laws; provided, however, that no such rule or regulation shall be effective unless and until it has been approved at a meeting of the members.

Section 6. Dissolution. The Association may be dissolved with the assent given in writing and signed by not less than two-thirds of the Owners. Upon dissolution, other than incident to a merger or consolidation, and after payment of any obligations of the Association, the assets of the Association shall be dedicated to an appropriate public agency or other nonprofit corporation for use for purposes similar to those for which this association was created. In the event that such dedication is refused acceptance, such assets shall be granted, conveyed and assigned to any nonprofit corporation, association or trust to be devoted to such similar purpose.

IN WITNESS	WHEREOF, the undersigned	ed Declarant has	executed this	Declaration	this
day of	, 2000.				

DECLARANT:
SADDLEBROOK PROPERTIES, LLC,
a Nebraska limited liability company

John C. Czerwinski, Jr., Manager

THE FIRST NATIONAL BANK OF OMAHA,

N.A.

Attest:

y: Sever Vice Report

IIS:

STATE OF NEBRASKA)) ss.
COUNTY OF DOUGLAS)
The foregoing instrument was acknowledged before me this day of
Socies MS Coloro Notary Public A GENERAL HOTARY-State of Nebraska LOUISE N. SCOLARO My Comm. Exp. Oct. 7, 2001
STATE OF NEBRASKA)
COUNTY OF DOUGLAS)
The foregoing instrument was acknowledged before me this 30 day of ATROC. 2000, by PICHARD A FRANCEN , SR VICE PRESIDENT of FORST
, on behalf of the corporation.
8 MAHA
Notary Public
GENERAL NOTARY-State of Nebraska TRACY MORRISON WY Comm. Exp. Dec. 24, 2003



DECLARATION OF COVENANTS

First Amendment 12/24/2003

Adds Lots 232-382 and outlots 13-15



MISC

2003246714



)EC 24 2003 13:30 P - 3

RICHARD N TAKECHI REGISTER OF DEEDS DOUBLAS COUNTY, NE

After recording, please return to:

James F. Kasher CROKER, HUCK, KASHER, DeWITT, ANDERSON & GONDERINGER, P.C. 2120 South 72nd Street, Suite 1250 Omaha, NE 68124

FIRST AMENDMENT TO DECLARATION OF COVENANTS, CONDITIONS AND RESTRICTIONS FOR SADDLEBROOK, A SUBDIVISION IN DOUGLAS COUNTY, NEBRASKA

THIS FIRST AMENDMENT TO DECLARATION OF COVENANTS, CONDITIONS AND RESTRICTIONS is made on the date hereinafter set forth by SADDLEBROOK PROPERTIES, LLC, a Nebraska limited liability company, hereinafter referred to as "Declarant".

WITNESSETH:

WHEREAS, the undersigned is the Declarant under a certain Declaration of Covenants, Conditions and Restrictions for Saddlebrook, a Subdivision in Douglas County, Nebraska (the "Declaration"), which Declaration was filed for record in the office of the Register of Deeds of Douglas County, Nebraska, on November 9, 2000, in Misc. Book 1358 at Pages 018 through 029, inclusive, and which governs Lots 73 through 229, inclusive, and Outlots 5 through 12, inclusive, in Saddlebrook, a subdivision as surveyed, platted and recorded in Douglas County, Nebraska; and

WHEREAS, Declarant is the owner of certain real estate hereinafter referred to as the "Properties" in the County of Douglas, State of Nebraska, described as follows:

Lots 232 through 382, inclusive, and Outlots 13 through 15, inclusive, in Saddlebrook, a subdivision as surveyed, platted, and recorded in Douglas County, Nebraska;

and

WHEREAS, pursuant to the terms and conditions of Article VI, Section 3 of the Declaration, Declarant is desirous of subjecting the Properties to the easements, restrictions, covenants and conditions for use set forth in the Declaration for the purpose of protecting the value and desirability of the Properties.

1145491 15

BKP C/O COMP

DEL M SCAN EV X

NOW THEREFORE, Declarant hereby declares that all of the Properties shall be held, sold and conveyed subject to the easements, restrictions, covenants and conditions set forth in the Declaration as if same had been included at the time of the execution and filing of the Declaration. The Properties now being included in the Declaration shall be subject to all of the time periods referenced in the Declaration in the same manner as if they had originally been included in the Declaration. It is the intent hereof that the Properties shall be considered to have been covered by the Declaration from the time of its filing to allow for continuity among all of the Lots covered by the Declaration.

In addition, under Section 7 of Article I of the Definitions of the Declaration, Declarant adds the following Outlots:

Outlot 13: Common facilities for path, sidewalk and/or green area.

Outlot 14: Common facilities for path, sidewalk and/or green area.

Outlot 15: Common facilities for path, sidewalk and/or green area.

IN WITNESS WHEREOF, the undersigned Declarant has executed this Amendment to Declaration this day of <u>Juccender</u>, 2003.

SADDLEBROOK PROPERTIES, LLC, a Nebraska limited liability company

By:

John C. Czerwinski, Jr., Manager

THE FIRST NATIONAL BANK OF OMAHA, a national banking association

By:

its. / //ae//

STATE OF NEBRASKA) ss.
COUNTY OF DOUGLAS)
The foregoing instrument was acknowledged before me this 3 day of Accumbia, 2003, by JOHN C. CZERWINSKI, JR., Manager of Saddlebrook Properties, LLC, a Nebraska limited liability company, on behalf of the company.
GENERAL NOTARY-State of Nebraska LISA M. ROBBINS My Comm. Exp. May 1, 2004 Notary Public
STATE OF NEBRASKA)
) ss. COUNTY OF DOUGLAS)
The foregoing instrument was acknowledged before me this Other day of October J. Hovak, Vice President of The First National Bank of Omaha, a national banking association, on behalf of the corporation.
GENERAL NOTARY-State of Nebraska A GENERAL NOTARY-State of Nebraska PAMELA M. WAITE PAMELA M. WAITE PAMELA M. WAITE PAMELA M. WAITE Notary Public



DECLARATION OF COVENANTS

Second Amendment 12/24/2003

Adds Lots 383-427 and Outlot 16





MISC

2005136359



OCT 31 2005 14:40 P = 4

After recording, please return to:

James F. Kasher CROKER, HUCK, KASHER, DeWITT, ANDERSON & GONDERINGER, P.C. 2120 South 72nd Street, Suite 1200 Omaha, NE 68124



SECOND AMENDMENT TO PECLARATION OF COVENANTS, CONDITIONS AND RESTRICTIONS FOR SADDLEBROOK, A SUBDIVISION IN DOUGLAS COUNTY, NEBRASKA


THIS SECOND AMENDMENT TO DECLARATION OF COVENANTS, CONDITIONS AND RESTRICTIONS is made on the date hereinafter set forth by SADDLEBROOK PROPERTIES, LLC, a Nebraska limited liability company, hereinafter referred to as "Declarant".

WITNESSETH:

WHEREAS, the undersigned is the Declarant under a certain Declaration of Covenants, Conditions and Restrictions for Saddlebrook, a Subdivision in Douglas County, Nebraska (the "Declaration"), which Declaration was filed for record in the office of the Register of Deeds of Douglas County, Nebraska, on November 9, 2000, in Misc. Book 1358 at Pages 018 through 029, inclusive, and which governs Lots 73 through 229, inclusive, and Outlots 5 through 12, inclusive, in Saddlebrook, a subdivision as surveyed, platted and recorded in Douglas County, Nebraska; and

WHEREAS, the undersigned is the Declarant under a certain First Amendment to Declaration of Covenants, Conditions, and Restrictions for Saddlebrook, a Subdivision in Douglas County, Nebraska (the "First Amendment to Declaration") which was filed for record in the office of the Register of Deeds of Douglas County, Nebraska, on December 24, 2003, in Instrument 2003246714 and which governs Lots 232 through 382, inclusive, in Saddlebrook, a subdivision as surveyed, platted, and recorded in Douglas County, Nebraska; and

WHEREAS, Declarant is the owner of certain real estate hereinafter referred to as the "Properties" in the County of Douglas, State of Nebraska, described as follows:





Lots 383 through 427, inclusive, and Outlot 16, inclusive, in Saddlebrook, a subdivision as surveyed, platted, and recorded in Douglas County, Nebraska; and

WHEREAS, pursuant to the terms and conditions of Article VI, Section 3 of the Declaration, Declarant is desirous of subjecting the Properties to the easements, restrictions, covenants and conditions for use set forth in the Declaration for the purpose of protecting the value and desirability of the Properties.

NOW THEREFORE, Declarant hereby declares that all of the Properties shall be held, sold and conveyed subject to the easements, restrictions, covenants and conditions set forth in the Declaration as if same had been included at the time of the execution and filing of the Declaration. The Properties now being included in the Declaration shall be subject to all of the time periods referenced in the Declaration in the same manner as if they had originally been included in the Declaration. It is the intent hereof that the Properties shall be considered to have been covered by the Declaration from the time of its filing to allow for continuity among all of the Lots covered by the Declaration.

In addition, under Section 7 of Article I of the Definitions of the Declaration, Declarant adds the following Outlot:

Outlot 16: Common facilities for path, sidewalk and/or green area.

In addition, under Section 1 of Article IV of the Architectural Control of the Declaration, Declarant adds mailboxes to the list of external improvements that require express prior written approval of the Declarant.

IN WITNESS WHEREOF, the undersigned Declarant has executed this Amendment to Declaration this _/s day of _?rest_______, 2005.

By:

SADDLEBROOK PROPERTIES, LLC, a Nebraska limited liability company

John C. Czerwinski, Jr., Manager

THE FIRST NATIONAL BANK OF OMAHA, a national banking association

By: Total House
Uses Pre


STATE OF NEBRASKA)) ss.
COUNTY OF DOUGLAS)
The foregoing instrument was acknowledged before me this 18 day of mais , 2005, by JOHN C. CZERWINSKI, JR., Manager of Saddlebrook Properties, LLC, a Nebraska limited liability company, on behalf of the company.
GENERAL NOTAY - State of Nationals LIBA M. ROBBINS My Comm. Exp. May 1, 2008 Notary Public
STATE OF NEBRASKA)) ss. COUNTY OF DOUGLAS)
The foregoing instrument was acknowledged before me this 27th day of
A GENERAL NOTARY-State of Nebraska THACY MORRISON My Comm. Ero. Dec. 24 2007 Notary Public

CONSENT AND APPROVAL

FIRST NATIONAL BANK OF OMAHA, N.A., a national banking association, hereby acknowledges receipt of notice of Declarant's intent to record the foregoing Second Amendment To Declaration of Covenants, Conditions and Restrictions for Saddlebrook with respect to the real property described therein, and does further approve the contents thereof and consent to filing of same in the office of the Register of Deeds of Douglas County, Nebraska.

Dated this 2717 day of Junit	, 2005.
	FIRST NATIONAL BANK OF OMAHA, N.A.
Attest:	By: Told House
Secretary 1.1.	its.
STATE OF NEBRASKA)) ss.	
COUNTY OF DOUGLAS)	
The foregoing instrument was acknowledge by Pober J. Hozak, Vice Pobesion OMAHA, N.A., on behalf of the bank.	ged before me this 27th day of JUNE, 2005,
GENERAL NOTARY-State of Nebraska TRACY MORRISON My Comm. Exp. Dec. 24, 2007	Notary Public

00260886.WPD



DECLARATION OF COVENANTS

Third Amendment 06/20/2007

Changes made by First National Bank, extended their Declarant status to January 1, 2012



MISC

2007069869



JUN 20 2007 15:18 P (



THIRD AMENDMENT TO DECLARATION OF COVENANTS, CONDITIONS AND RESTRICTIONS FOR SADDLEBROOK, A SUBDIVISION IN DOUGLAS COUNTY, NEBRASKA

This Third Amendment to Declaration of Covenants, Conditions and Restrictions (this "Amendment") is made this 19th day of June, 2007, by First National Bank of Omaha, a national banking association, hereinafter referred to as the "Declarant", to the Declaration of Covenants, Conditions and Restrictions for Lots 73 through 229, Inclusive, and Outlots 5 through 12, Inclusive, Saddlebrook, a Subdivision as Surveyed, Platted, and Recorded in Douglas County, Nebraska dated October 25, 2000, and filed with the Douglas County Register of Deeds on November 9, 2000, as Instrument Number 200015249, as amended by First Amendment to Declaration of Covenants, Conditions and Restrictions for Saddlebrook, a Subdivision in Douglas County, Nebraska dated December 3, 2003, and filed with the Douglas County Register of Deeds on December 24, 2003, as Instrument Number 2003246714, as further amended by Second Amendment to Declaration of Covenants, Conditions and Restrictions for Saddlebrook, a Subdivision in Douglas County, Nebraska dated June 27, 2005, and filed with the Douglas County Register of Deeds on October 31, 2005, as Instrument Number 2005136959 (as amended, the "Declaration").

* as Book 1358, Page 18/4

PRELIMINARY STATEMENT

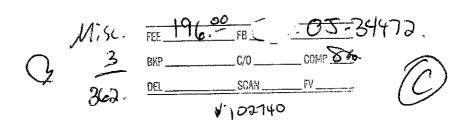
WHEREAS, the Declaration governs the following real estate:

Lots 73 through 229 and Outlots 5 through 12, inclusive in Saddlebrook, a Subdivision as surveyed, platted and recorded in Douglas County, Nebraska

Lots 232 through 382, inclusive in Saddlebrook, a Subdivision as surveyed, platted and recorded in Douglas County, Nebraska

Lots 383 through 427, inclusive, and Outlot 16, inclusive in Saddlebrook, a Subdivision as surveyed, platted and recorded in Douglas County, Nebraska

Return to: James D. Buser Pansing Hogan Ernst & Bachman, LLP 10250 Regency Circle, Suite 300 Omaha, Nebraska 68114



WHEREAS, the Declarant is the successor declarant under the Declaration pursuant to Assignment dated July 18, 2006, and filed with the Douglas County Register of Deeds on July 24, 2006, as Instrument Number 2006083289; and

WHEREAS, the Declaration provides that the "Declaration may be amended by the Declarant, or any person, firm, corporation, partnership or entity designated in writing by the Declarant, in any manner is shall determine in it full and absolute discretion for a period of seven (7) years from the date hereof".

WHEREAS, pursuant to Article VI, Section 3 of the Declaration, the "Declaration may be amended at any time by an instrument signed by Declarant".

WHEREAS, the Declarant wishes to amend certain terms of the Declaration.

NOW, THEREFORE, the Declarant, pursuant to the rights granted to it under the Declaration, hereby amends the Declaration in the following particulars:

1. Extension of Amendment Rights. The third paragraph in the Witnesseth Section shall be deleted in its entirety and the following shall be inserted in lieu thereof:

NOW THEREFORE, Declarant hereby declares that all of the Properties shall be held, sold and conveyed subject to the following easements, restrictions, covenants and conditions which are for the purpose of protecting the value and desirability of, and which shall run with the real property above described and shall be binding on all parties having any right, title or interest in the Properties or any part thereof, their heirs, successors and assigns, and shall inure to the benefit of each owner thereof for a period of twenty-five (25) years from the date of filing this Declaration, at which time this Declaration shall be automatically extended for successive periods of ten (10) years, unless terminated by written agreement of two-thirds (2/3) majority of the then owners of the Lots, said agreement to be executed and recorded in the manner provided by law for conveyance of real estate in the State of Nebraska. This Declaration may be amended by the Declarant, or any person, firm, corporation, partnership or entity designated in writing by the Declarant, in any manner it shall determine in its full and absolute discretion for a period ending January 1, 2012. Any Amendment must be recorded. The terms and provisions of Articles II and III herein, dealing with the structure and activities of the Association, shall not become effective until directed in writing by the Declarant or until January 1, 2012, whichever shall first occur.

- 2. <u>Class B Membership</u>. Article II, Section 2, Class B, (b) shall be deleted in its entirety and the following shall be inserted in lieu thereof:
 - b. January 1, 2012, or

3. <u>Architectural Control Committee</u>. Article IV, Section 5 shall be deleted in its entirety and the following shall be inserted in lieu thereof:

Prior to January 1, 2012, all privileges, rights, powers and authority may be exercised exclusively by the Declarant. After January 1, 2012, or at such earlier date as may be directed in writing by the Declarant, all privileges, rights, powers and authority under this Article shall be exercised by and vested in a Committee to be selected by the Association. If such a Committee has not been selected at that time or at any later time, the requirements of this Article shall not be applicable during the period when such Committee is not operating.

4. <u>Miscellaneous</u>. Except as amended and modified herein the Declaration shall continue in full force and effect in accordance with its terms.

FIRST NATIONAL BANK OF OMAHA, a national banking association

By: Delit from
Printed Name: Robert J. Horse
Title: Viel President

STATE OF NEBRASKA) ss. COUNTY OF DOUGLAS)

The foregoing instrument was acknowledge before me this 19 day of June, 2007 by Robert J. Horak , Vice President of First National Bank of Omaha, a national banking association, on behalf of the association.

GENERAL NOTARY-State of Nebraska
PAMELA M. WAITE
My Comm. Exp. Dec. 20, 2010

Hamele M. Waite Notary Public



DECLARATION OF COVENANTS

Fourth Amendment 12/23/2011

Adds the replats made by FNB, sets that undeveloped lots are not assessed HOA dues, and assigns Architectural Control for Charleston's lots to Charleston.



MISC

2011111009



DEC 23 2011 10:41 P - 5

This D-31472 207.50 See attational

> Received - DIANE L. BATTIATO Register of Deeds, Douglas County, NE 12/23/2011 10:41:07.97

FOURTH AMENDMENT TO
DECLARATION OF COVENANTS, CONDITIONS, AND RESTRICTIONS
FOR SADDLEBROOK, A SUBDIVISION

This Fourth Amendment to Declaration of Covenants, Conditions, and Restrictions (this "Amendment") is made on the date hereinafter set forth by First National Bank of Omaha, a national banking association, hereinafter referred to as "Declarant", to the Declaration of Covenants, Conditions, and Restrictions for Lots 73 through 229, Inclusive, and Outlots 5 through 12, Inclusive, Saddlebrook, a Subdivision as Surveyed, Platted, and Recorded in Douglas County, Nebraska dated October 25, 2000, and filed with the Douglas County Register of Deeds on November 9, 2000, as Instrument Number 200015249 (as Book 1358, Page 018), as amended by First Amendment to Declaration of Covenants, Conditions, and Restrictions for Saddlebrook, a Subdivision in Douglas County, Nebraska dated December 3, 2003 and filed with the Douglas County Register of Deeds on December 24, 2003, as Instrument Number 2003246714, as further amended by Second Amendment to Declaration of Covenants, Conditions, and Restrictions for Saddlebrook, a Subdivision in Douglas County, Nebraska dated June 27, 2005 and filed with the Douglas County Register of Deeds on October 31, 2005, as Instrument Number 2005136959, as further amended by Third Amendment to Declaration of Covenants, Conditions, and Restrictions for Saddlebrook, a Subdivision in Douglas County, Nebraska dated June 19, 2007 and filed with the Douglas County Register of Deeds on June 20, 2007 as Instrument Number 2007069869 (as amended, the "Declaration").

IN DOUGLAS COUNTY, NEBRASKA

PRELIMINARY STATEMENT

WHEREAS, the Declaration governs the following real estate:

Lots 73 through 222, 227 through 229, 232, 240 through 246, 254, 258 through 325, 328 through 336, 339 through 375, 378, 381, 382, 386, 387, 396 through 413, 416 through 422, 425 through 427 and Outlots 5 through 16, inclusive in Saddlebrook, a subdivision as surveyed, platted and recorded in Douglas County, Nebraska;

Lots 1 through 4, inclusive in Saddlebrook Replat 3, a subdivision as surveyed, platted and recorded in Douglas County, Nebraska;

05-34475

1

1114549 ; com PANSI

Lots 1 through 7, inclusive in Saddlebrook Replat 12, a subdivision as 55-34484 surveyed, platted and recorded in Douglas County, Nebraska;

Lots 1 through 7, inclusive in Saddlebrook Replat 7, a subdivision as 05-34479 surveyed, platted and recorded in Douglas County, Nebraska;

Lots 1 through 3, inclusive in Saddlebrook Replat 6, a subdivision as 0T-34478 surveyed, platted and recorded in Douglas County, Nebraska;

Lots 1 and 2, inclusive in Saddlebrook Replat 1, a subdivision as surveyed, 05-34473 platted and recorded in Douglas County, Nebraska;

Lots 1 and 2, inclusive in Saddlebrook Replat 2, a subdivision as surveyed, 57-344744 platted and recorded in Douglas County, Nebraska;

Lots 1 and 2, inclusive in Saddlebrook Replat 4, a subdivision as surveyed, 51-34476 platted and recorded in Douglas County, Nebraska;

Lots 1 and 2, inclusive in Saddlebrook Replat 5, a subdivision as surveyed, 57-34477 platted and recorded in Douglas County, Nebraska;

Lots 1 through 3, inclusive in Saddlebrook Replat 9, a subdivision as 05-34481 surveyed, platted and recorded in Douglas County, Nebraska;

Lots 1 through 8, inclusive in Saddlebrook Replat 8, a subdivision as 55-34480 surveyed, platted and recorded in Douglas County, Nebraska;

Lots 1 and 2, inclusive in Saddlebrook Replat 10, a subdivision as surveyed, 07-34482 platted and recorded in Douglas County, Nebraska;

Lots 1 and 2, inclusive in Saddlebrook Replat 11, a subdivision as surveyed, 55-34483 platted and recorded in Douglas County, Nebraska;

WHEREAS, the Declarant is the successor declarant under the Declaration pursuant to Assignment dated July 18, 2006, and filed with the Douglas County Register of Deeds on July 24, 2006, as Instrument Number 2006083289; and

WHEREAS, the Declaration provides that the "Declaration may be amended by the Declarant, or any person, firm, corporation, partnership or entity designated in writing by the Declarant, in any manner it shall determine in its full and absolute discretion for a period ending January 1, 2012."

WHEREAS, the Declarant wishes to amend certain terms of the Declaration.

NOW, THEREFORE, the Declarant, pursuant to the rights granted to it under the Declaration, hereby amends the Declaration in the following particulars:

1. <u>Extension of Amendment Rights.</u> The third paragraph in the Witnesseth Section shall be deleted in its entirety and the following shall be inserted in lieu thereof:

NOW THEREFORE, Declarant hereby declares that all of the Properties shall be held, sold and conveyed subject to the following easements, restrictions, covenants and conditions which are for the purpose of protecting the value and desirability of, and which shall run with the real property above described and shall be binding on all parties having any right, title or interest in the Properties or any part thereof, their heirs, successors and assigns, and shall inure to the benefit of each owner thereof for a period of twenty-five (25) years from the date of filing this Declaration, at which time this Declaration shall be automatically extended for successive periods of ten (10) years, unless terminated by written agreement of two-thirds (2/3) majority of the then owners of the Lots, said agreement to be executed and recorded in the manner provided by law for conveyance of real estate in the State of Nebraska. This Declaration may be amended by the Declarant, or any person, firm, corporation, partnership or entity designated in writing by the Declarant, in any manner it shall determine in its full and absolute discretion for a period ending January 1, 2013. Any Amendment must be recorded. The terms and provisions of Articles II and III herein, dealing with the structure and activities of the Association, shall not become effective until directed in writing by the Declarant or until January 1, 2012, whichever shall first occur.

2. <u>Rate of Assessment.</u> Article III, Section 6 shall be deleted in its entirety and the following shall be inserted in lieu thereof:

)

Section 6. <u>Rate of Assessment.</u> Both annual and special assessments must be fixed at a uniform rate for all lots, except that no lot shall be subject to dues or special assessments until a completed residence has been constructed thereon.

3. Architectural Control Committee. Article IV, Section 5 shall be deleted in its entirety and the following shall be inserted in lieu thereof:

Prior to January 1, 2012, all privileges, rights, powers and authority may be exercised exclusively by the Declarant. After January 1, 2012, or at such earlier date as may be directed in writing by the Declarant, all privileges, rights, powers and authority under this Article shall be exercised by and vested in a Committee to be selected by the Association, except as follows:

Declarant shall continue to retain the single and unilateral authority to approve or disapprove Plans for Lot 1 in Replat 1, Lots 1, 2, 3 and 4 in Replat 3, Lot 1 in Replat 4, Lots 1 and 2 in Replat 6, Lots 1 and 5 in Replat 7, Lots 1, 3, 5, 6, 7 and 8 in Replat

8, Lots 1, 2 and 3 in Replat 9, Lot 2 in Replat 5, Lot 1 in Replat 10, Lots 1 and 2 in Replat 11, Lots 2, 3, 4, 5, 6, and 7 in Replat 12, and Lots 217, 222, 229, 240, 273, 274, 275, 276, 282, 290, 312, 313, 355, 359, 386, 396, 397, 398, 399, 408, 420, 421, 422 and 427, in Saddlebrook, a subdivision as surveyed, platted and recorded in Douglas County, Nebraska; (the "Declarant Lots") until such time as residences have been constructed and fully completed on all Declarant Lots. The right of Declarant to approve or disapprove construction on the Declarant Lots shall be assignable by Declarant, and shall expire upon the completion of all construction on all of the Declarant Lots.

4. <u>Miscellaneous</u>. Except as amended and modified herein the Declaration shall continue in full force and effect in accordance with its terms.

[Space Below Intentionally Left Blank – Signature Page to Follow]

FIRST NATIONAL BANK

a national banking association

	By: 27. El Printed Name: Bradly 7. brunnand Title: V
STATE OF NEBRASKA)	
)ss. COUNTY OF DOUGLAS)	
by Bradley Brammand	wledged before me this 191 day of Occurren, 2011, _, Vice President of First National Bank of
Omaha, a national banking association, on be GENERAL NOTARY - State of Mebraska FALLON SAVAGE My Comm. Exp. Dec. 3, 2015	Notary Public