and Declarant shall be responsible for operating and maintaining the common entrance.

45-14120D Section 4. Special Assessments. In addition to the annual assessments authorized above, the Association may levy, in any assessment year, a special assessment applicable to that year only, for the purpose of defraying, in whole or in part, the cost of any construction, reconstruction, repair or replacement of a improvement upon the Common Facilities, including capital fixtures and personal property related thereto, or the amount by which the Board of Directors estimate that actual costs, expenses and liabilities of the Association, will exceed those budgeted for the fiscal year, <u>provided that</u> any assessment shall have the assent of two-thirds (2/3) of the votes of the members who are voted in person or by proxy at a meeting duly called for this purpose.

Uniform Rate of Assessment. Section 5. Both annual and special assessments must be fixed at uniform rate for all Lots.

Section 6. Date of Commencement of Annual Assessment: The annual assessments provided for herein shall Due Dates. commence as to all Lots at such time and in such amount as may be determined by the Board of Directors. Thereafter, the Board of Directors shall fix the amount of the annual assessment in the manner provided in Section 3 and the assessment year shall be deemed to begin on January 1 of one year and end on December 31 of the same year. Assessments may be collected on whatever basis is deemed to be reasonable by the Board of Directors, but in no event less often than annually. The Association shall, upon demand, and for a reasonable charge, furnish a certificate signed by an officer of the Association setting forth whether the assessments on a specified Lot have been paid. **A** properly executed certificate of the Association as to the status of assessments on a Lot is binding upon the Association as of the date of its issuance.

Section 7. Effect of Non-Payment of Assessments: Any assessment, or part thereof, Remedies of the Association. not paid within ten (10) days after the due date shall also bear an additional assessment equal to one-fifth (1/5) of the amount of the unpaid assessment. The Association may bring an action at law against the Owner personally obligated to pay any delinquent assessment, or may foreclose the lien against the Owner's Lot in the same manner as mortgages or other liens against real property are enforceable in the State of Nebraska at the time such lien arises. No Owner may waive or otherwise escape liability for the assessments provided for herein by abandonment of the Owner's Lot.

95-14120E

、このないないないないないないです。

「小田田の家の調査

Section 8. Subordination of the Lien to Mortgages. The lien of the assessments provided for herein shall be subordinate to the lien of any first mortgage. Sale or transfer of any Lot shall not affect the assessment lien. However, the sale or transfer of any Lot pursuant to mortgage foreclosure or any proceeding in lieu thereof, shall extinguish the lien of such assessment as to payments which become due prior to such sale or transfer. No sale or transfer shall release such Lot from liability for any assessments thereafter becoming due or from the lien thereof.

### ARTICLE IV

E.

804

ないたいというないないない

#### ARCHITECTURAL CONTROL

No building, fence, wall or other structure shall be commenced, erected or maintained upon the Properties, nor shall any exterior addition to or change or alteration therein be made until the plans and specifications showing the nature, kind, shape, height, materials, exterior color scheme, and location of the same shall have been submitted to and approved in writing as to harmony of external design and location in relation to surrounding structures and topography by the Declarant Donald M. Vervaecke, or by an architectural committee composed of three or more representatives appointed by the Declarant Donald M. Vervaecke ("Committee"). In the event Donald M. Vervaecke or his designated Committee fails to approve or disapprove such design and location within thirty (30) days after said plans and specifications have been submitted to him, approval will not be complied with. All owners shall submit plans and specifications to the Declarant Donald M. Vervaecke, or the Committee, in When the same have been approved by the Declarant duplicate. Donald M. Vervaecke, or the Committee, the approval shall be designated on the duplicate plans, one copy shall be returned to the owner and the other copy shall be retained by the Declarant Donald M. Vervaecke, or the Committee. After January 1, 2000, or after ninety percent (90%) of the Lots comprising the Properties have been improved with residence buildings, whichever shall first occur, all privileges, rights, powers and authority under this Article shall be exercised by and vested in a Committee to be selected by the owners of a majority of the Lots. If such a Committee has not been selected at that time or at any later time, the requirements of this Article shall not be applicable.

#### ARTICLE V

#### GENERAL RESTRICTIONS

<u>Section 1.</u> <u>Buildings or Uses Other Than for</u> <u>Residential Purposes</u>. No building or structure of any sort may ever be placed, erected or used for business, professional, trade or commercial purposes on any of the Lots within the Properties.

- 6 -

No Lots shall be used except for residential purposes. Provided, however, this prohibition shall not apply:

A. To any building or structure that is to be used exclusively by a public utility company in connection with the furnishing of public utility services to the Properties, or

95-14120F

The state of the s

- B. To any portion of a building used by Declarant Donald M. Vervaecke, his licensees or assigns, for a manager's office or a sales office; or
- C. To any portion of a building leased for residential purposes for a term of one (1) year or more, or
- D. If written permission for such placement erection or use under ( $\lambda$ ) or (B) above is first obtained from the Declarant Donald M. Vervaecke, or the Committee.

Permission of the Committee is not required for exception (C) above.

Section 2. Pences, Etc.. No fence shall be erected or permitted to remain in front of the minimum building setback line applicable to any Lot on the Properties. Not boat, camping trailer, campers (if removed from the carrying vehicle), autodrawn trailers of any kind, mobile or motor home, snowmobile, truck, bus, grading or excavating equipment or other heavy machinery or equipment, or aircraft shall be stored outside the garage or in any manner left exposed on any lot at any time. No automobile or other vehicle undergoing repair shall be left exposed on any lot at any time. This restriction shall not apply to trucks or commercial vehicles within the Properties which are necessary for the construction of residential dwellings or maintenance of the same. Boats, campers or mobile motor homes may be parked on the property for a period not to exceed seven days without securing approval from Declarant Donald M. Vervaecke. No external television or radio antenna or satellite receiving dish shall hereafter be erected on or about any of the building sites or Lots with the Properties. No clothesline or clothes hangers may be constructed or used unless completely concealed with enclosed patio areas.

Section 3. Temporary Structure. No trailer, basement, tent, shack, garage, barn or other outbuilding shall at any time be used for human habitation, temporarily or permanently, nor shall any structure of a temporary character be used for human habitation. Provided, however, nothing contained herein shall restrict Declarant Donald M. Vervaecke, or his assigns from locating, constructing or moving a temporary real estate and/or

町のあるない

95-141200

1à

construction office on any building site in the Properties to be used during the period of the construction and sale of the Lots within the Properties. Declarant Donald M. Vervaecke, or his assigns may also erect and maintain model homes for sales purposes, and rental and lease purposes, and may operate such office or offices therein for so long as it deems necessary for the purposes of selling, renting or leasing the Properties.

Section 4. Livestock and Poultry Prohibited. No stable or other shelter for any animal, livestock, fowl or poultry shall be erected, altered, placed or permitted to remain on any Lot except that a dog house shall be permitted provided the construction plans and specifications and the location of the proposed structure have first been approved in writing by the Declarant Donald M. Vervaecke, or the Committee. Dog runs shall be placed at the rear of the building. No animals, livestock, fowl or poultry of any kind shall be raised, bred or kept on any Lot, except that no more than two dogs, cats or other household pets maintained within the dwellings may be kept, provided that they are not kept, bred or maintained for any commercial purpose.

Section 5. Drainage. The Declarants have created a water drainage plan by grading the property and installing improvements and easements for storm drainage in accordance with accepted engineering principals. No building shall be placed, nor any Lot graded to interfere with such water drainage plan nor cause damage to the building or neighboring building or lots. No planting or other materials shall be placed or be permitted to remain, or other activities undertaken, which may damage or interfere with storm drainage, create erosion or sliding problems, or which may change the direction or flow of drainage channels or obstruct or retard the flow of water through drainage channels.

Section 6. Billboards Prohibited. The construction, placing or maintenance of billboards, advertising boards or structures or "for sale" or "for rent" signs on any building site in the Properties is expressly prohibited except that "for sale" or "for rent" signs may be placed by others after first obtaining the written consent of the Declarant Donald M. Vervaecke; provided, however, that the permission of Declarant Donald M. Vervaecke, shall not be required hereunder after January 1, 2000.

Section 7. Noxious Activity. No noxious or offensive activity shall occur on the Properties, nor shall any trash, ashes or other refuse be thrown, placed or dumped upon any vacant building site, nor shall anything ever be done which may be or become an annoyance or nuisance to the neighborhood. Any exterior lighting installed on any Lot shall either be indirect or of such controlled focus and intensity as not to disturb the residence of any adjacent property.

(15-14120H

Trash Incinerators. No incinerator or Section 8. trash burner shall be permitted on any Lot unless the same is incorporated unto the dwelling and not exposed to view from the outside of the dwelling. No garbage, trash can, trash container or fuel tank shall be permitted to remain outside of any dvelling, except for pick-up purposes. During the period of construction, however, there may be occasions when it will be necessary to use temporary propane tanks until gas has been installed in the subdivision, and the temporary installation of these propane tanks is specifically allowed. No garden, lawn or maintenance equipment of any kind whatsoever shall be stored or permitted to remain outside of any dwelling except when in actual use unless completely screened from view from every street and from all other Lots in the Properties.

Section 9. General Building Restrictions. All Lots within the Properties shall be used only for detached single family residences, and no more than one single family dwelling with garage attached shall be erected, altered, placed or permitted to remain on any one of said Lots and no homes may be attached as duplexes by use of zero lot line and party wall. All telephone and electric power service from property line to the residence shall be underground. A dwelling on which construction has begun must be completed within one (1) year from the date the foundation was dug for said dwelling. No dwelling shall exceed two and one-half  $(2\frac{1}{2})$  stories in height. All homes constructed on said Lots must have two-car garages. All homes must have a minimum building setback from the closest part of the building to front lot line of at least twenty-five (25) feet. The ground floor enclosed area of every one-story single family dwelling, exclusive of open porches, open breeze ways, basements and garages, shall not be less than nine hundred (900) square feet. The above ground total finished living area of every multi-level single family dwelling shall be not less than one thousand one hundred (1,100) square feet. All exposed foundations of each improved lot shall be constructed to meet either one of the following requirements:

- A. The foundation facing the public or private street (front) shall be faced with brick, and all other foundations shall be painted to harmonize with the exterior of the building;
- B. All exposed foundations shall be bricked, brickscored concrete block painted in brick colors to harmonize with the exterior of the home, concrete brick or painted, poured foundations with brick design. Foundations may also be finished with stucco provided the same shall harmonize with the architectural design of the dwelling.

<u>Section 10</u>. <u>Home Occupations</u>. No home occupations shall be permitted other than those enumerated under the Bellevue City Code.

45-141201

「「「「「「「「「」」」」というというというという」

なないないないというである

1.1.1

Section 11. Trees and Sodding. Within six (6) months of the completion of the building on each Lot, the owner shall cause to be planted in the front yard of each lot one tree of at least one and one-half  $(1\frac{1}{2})$  inches in diameter. In addition, the owner shall sod all area in front of the dwelling within six (6) months of the date the building is completed.

Section 12. SID Easement. A perpetual license and easement is hereby reserved in favor of and granted to Sanitary and Improvement District No. 168, or any other Sanitary and Improvement District which covers the individual Lot, of Sarpy County, Nebraska, its successors and assigns, to construct, operate, maintain, repair and use Sanitary and Storm Sewers as defined on the Plat prepared by Thompson, Dreessen & Dorner, approved by the City of Bellevue, and filed with the Register of Deeds of Sarpy County, Nebraska.

Section 13. Easements. A perpetual license and easement is hereby reserved in favor of and granted to U. S. West, Metropolitan Utilities District and the Omaha Public Power District, their successors and assigns, to erect and operate, maintain, repair and renew cables, conduits and other instrumentalities and to extend wires for the carrying and transmission of electric current for light, heat, gas and power and telephone as shown on the Plat filed with the Register of Deeds of Sarpy County, Nebraska. No permanent buildings shall be placed in perpetual easements, but the same may be used for gardens, shrubs, sidewalks, driveways, landscaping and other purposes that do not then or later interfere with the aforesaid uses or rights herein granted.

### ARTICLE VI

#### GENERAL PROVISIONS

Section 1. Enforcement. The Declarant Donald M. Vervaecke, or any Owner, shall have the right to enforce by any proceeding at law or in equity all restrictions, conditions, covenants, reservations, liens and charges now or hereafter imposed by the provisions of this Declaration. Failure by the Declarant Donald M. Vervaecke, or by any Owner to enforce any covenants or restrictions herein contained shall in no event be deemed a waiver of the right to do so thereafter.

<u>Section 2</u>. <u>Severability</u>. Invalidation of any one of these covenants or restrictions by judgment or court order shall in no way affect any other provisions which shall remain in full force and effect.

- 10 -

95-14120J

IN WITNESS WHEREOF, the undersigned Declarants have executed this Declaration this  $24^{4}$  day of August, 1995.

K

Donald M. Vervaecke, Trustee of the Maurice M. Vervaecke Family Trust

Donald M.- Vervaecke, Trustee of the Vervaecke Irrevocable Trust Dated May 24, 1994

M. Munche, In 1. Vervaecke, In Individually

Vervaecke

uerlle g. Vervaeche

aus Scolaro

r 5 Scolaro

Patricia Whitley

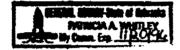
- 11 -

95-14120K

BENCHMARK HOMES. INC

STATE OF NEBRASKA, ) ) ss. COUNTY OF DOUGLAS. )


Before me, a Notary Public, personally appeared Donald M. Vervaecke as Trustee of the Maurice M. Vervaecke Family Trust and as Trustee of the Vervaecke Irrevocable Trust Dated May 24, 1994, known to me to be the identical person who executed the foregoing Declaration and acknowledged the execution of the foregoing to be his voluntary act and deed.



Notary Public

STATE OF NEBRASKA, ) ) ss. COUNTY OF DOUGLAS. )


Before me, a Notary Public, personally appeared Donald M. Vervaecke, husband of Marlee L. Vervaecke, known to me to be the identical person who executed the foregoing Declaration and acknowledged the execution of the foregoing to be his voluntary act and deed.



Notary Public

STATE OF NEBRASKA, ) ) ss. COUNTY OF DOUGLAS. )

Before me, a Notary Public, personally appeared Marlee L. Vervaecke, wife of Donald M. Vervaecke, known to me to be the identical person who executed the foregoing Declaration and acknowledged the execution of the foregoing to be her voluntary act and deed.




a lichetle Notary

- 12 -

45-14120L

STATE OF NEBRASKA, 1 SS. ۱ COUNTY OF DOUGLAS.


Before me, a Notary Public, personally appeared Lucille A. Vervaecke, a single person, known to me to be the identical person who executed the foregoing Declaration and acknowledged the execution of the foregoing to be her voluntary act and deed.



lithe Notary Public

STATE OF NEBRASKA, SS. COUNTY OF DOUGLAS.


Before me, a Notary Public, personally appeared Louise N. Scolaro, wife of Augustine S. Scolaro, known to me to be the identical person who executed the foregoing Declaration and acknowledged the execution of the foregoing to be her voluntary act and deed.



ndra K. Denson Notary Public

STATE OF NEBRASKA, SS. COUNTY OF DOUGLAS.

Before me, a Notary Public, personally appeared Augustine S. Scolaro, husband of Louise N. Scolaro, known to me to be the identical person who executed the foregoing Declaration and acknowledged the execution of the foregoing to be her voluntary act and deed.



K. Benson

Notary Public

- 13 -

STATE OF NEBRASKA. 1 85. COUNTY OF DOUGLAS.

Before me, a Notary Public, personally appeared Clifford L. Whitley, husband of Patricia A. Whitley, known to me to be the identical person who executed the foregoing Declaration and acknowledged the execution of the foregoing to be his voluntary act and deed.

Notary Public

95-14120M


STATE OF NEBRASKA, 1 SS. COUNTY OF DOUGLAS. 3

Before me, a Notary Public, personally appeared Patricia A. Whitley, wife of Clifford L. Whitley, known to me to be the identical person who executed the foregoing Declaration and acknowledged the execution of the foregoing to be his voluntary act and deed.

Notary Public

STATE OF NEBRASKA. SS. COUNTY OF DOUGLAS. )

Before me, a Notary Public, personally appeared John C. Czwerwinski, known to me to be the identical person who executed the foregoing Declaration as President of Benchmark Homes, Inc. and acknowledged the execution of the foregoing to be his voluntary act and deed and the voluntary act and deed of said corporation.



Notary Public

14 -

FILED SARPY CO. NE. INSTRUMENT NUMBER  $\frac{1000-05442}{2000-05442}$ 

2000 MR -9 PM 12: 18

REGISTER OF DEEDS

Counter Verify D.E. Proof Fee \$.43 Cash 🗍 Ck XI Chg 🔲

After recording, please return to:  $\mathcal{R} + \mathcal{R} \in \{0\}$ James F. Kasher CROKER, HUCK, KASHER, DeWITT, ANDERSON & GONDERINGER, P.C. 2120 South 72nd Street, Suite 1250 Omaha, NE 68124

# FIRST AMENDMENT TO DECLARATION OF RESTRICTIONS, COVENANTS AND CONDITIONS FOR LOTS 87 THROUGH 132, INCLUSIVE, SUNRISE ADDITION, A SUBDIVISION IN SARPY COUNTY, NEBRASKA

THIS FIRST AMENDMENT to a Declaration made on August 24, 1995, for Lots 87 through 132, inclusive, Sunrise Addition, a Subdivision in Sarpy County, Nebraska (the "Declaration"), is made on the date hereinafter set forth by BENCHMARK HOMES, INC., a Nebraska corporation, hereinafter referred to as "Benchmark".

# WITNESSETH:

WHEREAS, the Declaration was filed for record in the office of the Register of Deeds of Sarpy County, Nebraska, on August 25, 1995, as Instrument No. 95-14120, and governs Lots 87 through 132, inclusive, Sunrise Addition, a subdivision as surveyed, platted and recorded in Sarpy County, Nebraska; and

WHEREAS, Declarants Donald M. Vervaecke, Trustee of the Maurice M. Vervaecke Family Trust, and Donald M. Vervaecke, Trustee of the Vervaecke Irrevocable Trust dated May 24, 1994, have hereunder designated the right to amend the Declaration to Benchmark, pursuant to the terms and conditions of the introductory paragraphs of the Declaration; and

WHEREAS, pursuant to the terms and conditions of the Declaration, Benchmark desires to amend the text of Article II; Article III, <u>Covenants for Assessments</u>, Section 3, <u>Determination of Amount of Annual Assessments and Time for Making Such Determination</u>; Article IV, <u>Architectural Control</u>; and the text of Article V, <u>General Restrictions</u>, Section 6, <u>Billboards Prohibited</u>.

05442

and the first states

s.

2000-05442A

NOW THEREFORE, Benchmark hereby declares that Article II shall be amended to include a Section 3, which shall read as follows:

Section 3. The Sunrise Addition has been developed in phases, with each phase having its separate Declaration of Restrictions, Covenants and Conditions. The Association has been formed for the purpose of serving all the lots in several Sunrise phases and the Owners described in each of those Declarations will be members of the Association. The provisions for Class A and Class B membership shall apply within each of the Declarations, and so long as there is a Class B membership under any of the Declarations covering the Sunrise Addition, there shall be considered to be a Class B membership in all of them. As of the date of this Amendment, the Association will include Members being Owners of Lots 87 through 338, inclusive, in the Sunrise Addition in Sarpy County, Nebraska.

FURTHER, Benchmark hereby declares that Article III, Section 3, the seventh sentence shall be amended and shall read in part as follows:

As long as there is a Class B membership, the procedure for budgets, annual assessments and special assessments shall be waived and no assessments shall be levied;

FURTHER, Benchmark hereby declares that Article IV, the fourth sentence shall be amended and the fifth sentence shall be deleted and it shall read as follows:

After 90 percent of the Lots compromising the properties have been improved with residence buildings, all privileges, rights, powers and authority under this Article shall be exercised by and vested in a committee to be selected by the homeowners association, except that this provision shall not be applicable during any time when there is no such committee in existence.

FURTHER, Benchmark hereby declares that Article V, Section 6, shall be amended and shall read as follows:

No sign, picture, banner, poster or other object of any kind shall be erected, placed, displayed to the public view, or permitted to remain on any Lot except one (1) sign per Lot consisting of not more than six (6) square feet advertising a lot as "For Sale"; nor shall the premises be used in any way for any purpose which may endanger the health or unreasonably disturb the owner or owners of any Lot or any resident thereof. Further, no business activities of any kind whatsoever shall be conducted on any Lot. Provided, however, the foregoing paragraph shall not apply to the business activities, signs and billboards or the construction and maintenance of buildings, if any, by Declarant, their agents or assigns, during the construction and sale of the Lots.

In all other respects, the Declaration heretofore executed is hereby ratified and confirmed in its original form.

2000-05442B

IN WITNESS WHEREOF, Benchmark has executed this First Amendment to Declaration this 25 day of January , 2000.

**BENCHMARK HOMES, INC.,** 

Attest: Secretar

a Nebraska Corporation

By: John C. Czerwinski, Jr., President

STATE OF NEBRASKA ) ) ss. COUNTY OF DOUGLAS )

The foregoing instrument was acknowledged before me this  $\frac{2}{2}$ day of 2000, by JOHN C. CZERWINSKI, JR., President of Benchmark Homes, Inc., a Nebraska Corporation, on behalf of the corporation.

**GENERAL HOTARY-State of Nebraska** LOUISE N. SCOLARO My Comm. Exp. Oct. 7, 2001

unie MScolou

otary Public

Donald M. Vervaecke, Trustee of the Maurice M. Vervaecke Family Trust, and Donald M. Vervaecke, Trustee of the Vervaecke Irrevocable Trust dated May 24,1994, the Declarants under that certain Declaration dated August 24, 1995, pertaining to certain real estate known as Lots 87 through 132, inclusive, Sunrise Addition, Sarpy County, Nebraska, do hereby designate to Benchmark Homes, Inc., a Nebraska corporation ("Benchmark"), their successors and assigns, the right to amend said Declaration and the covenants contained therein in any manner as Benchmark shall determine in its full and absolute discretion to be appropriate and necessary.

IN WITNESS WHEREOF, the undersigned has caused these presents to be executed this 25 day of 2000.

Voralf -11 Temache Trustee

2002-054420

Donald M. Vervaecke, Trustee of the Maurice M. Vervaecke Family Trust

Barred M Henrache Trustee

Donald M. Vervaecke, Trustee of the Vervaecke Irrevocable Trust Dated May 24, 1994

STATE OF NEBRASKA ) ) ss. COUNTY OF DOUGLAS )

The foregoing instrument was acknowledged before me this  $\frac{15}{25}$  day of <u>OUNCELY</u>, 2000, by Donald M. Vervaecke as Trustee of the Maurice M. Vervaecke Family Trust and as Trustee of the Vervaecke Irrevocable Trust Dated May 24, 1994.

4

en C SENERAL NOTARY-State of Notary Public PATRICIA

65065.1

FILED SARPY CO. NE. INSTRUMENT NUMBER 2002-22721 2002-100 18 P 2: 15 F

PEGISTER OF EVEDS

Counter. Verify\_ D.E. Proof Fee \$. Cash 📋 Ck 🖾 Cing 🔲 141807

After recording, please return to:



James F. Kasher CROKER, HUCK, KASHER, DeWITT, ANDERSON & GONDERINGER, P.C. 2120 South 72nd Street, Suite 1250 Omaha, NE 68124

# AMENDED AND RESTATED DECLARATION OF COVENANTS, CONDITIONS AND RESTRICTIONS FOR LOTS 87 THROUGH 338, INCLUSIVE, SUNRISE ADDITION, A SUBDIVISION IN SARPY COUNTY, NEBRASKA

THIS AMENDED AND RESTATED DECLARATION is made on the date hereinafter set forth by BENCHMARK HOMES, INC., a Nebraska corporation, hereinafter referred to as "Declarant," or "Benchmark."

# WITNESSETH:

WHEREAS, Donald M. Vervaecke, Trustee of the Maurice M. Vervaecke Family Trust, Donald M. Vervaecke, Trustee of the Vervaecke Irrevocable Trust dated May 24, 1994, Marlee L. Vervaecke, Lucille A. Vervaecke, Louise N. Scolaro, Clifford L. Whitley, and Benchmark were the declarants under that certain Declaration for Sunrise Addition, a subdivision in Sarpy County, Nebraska, filed for record in the Office of the Register of Deeds of Sarpy County, Nebraska on August 25, 1995 as instrument number 95-14120 (the "Phase II Declaration"), which governs Lots 87 through 132, inclusive, in Sunrise Addition, a subdivision as surveyed, platted, and recorded in Sarpy County, Nebraska; and

WHEREAS, pursuant to the terms and conditions of the introductory paragraphs of the Phase II Declaration, the declarants thereunder reserved a right in Donald M. Vervaecke, or his designee, to amend the Phase II Declaration; and

WHEREAS, Donald M. Vervaecke's right to amend the Phase II Declaration was duly designated to the undersigned Declarant; and

WHEREAS, Donald M. Vervaecke, Trustee of the Maurice M. Vervaecke Family Trust, and Donald M. Vervaecke, Trustee of the Vervaecke Irrevocable Trust dated May 24, 1994, were the declarants under that certain Declaration for Sunrise Addition, a Subdivision in Sarpy County

2002-227214

Nebraska filed for record in the Office of the Register of Deeds of Sarpy County, Nebraska on May 9, 1996 as instrument number 96-08917 (the "Phase III Declaration"), which governs Lots 133 through 203, inclusive, in Sunrise Addition, a subdivision as surveyed, platted, and recorded in Sarpy County, Nebraska; and

WHEREAS, pursuant to the terms and conditions of the introductory paragraphs of the Phase III Declaration, the declarants thereunder reserved a right in Donald M. Vervaecke, or his designee, to amend the Phase III Declaration; and

WHEREAS, Donald M. Vervaecke's right to amend the Phase III Declaration was duly designated to the undersigned Declarant; and

WHEREAS, Benchmark is the Declarant under that certain Declaration of Covenants, Conditions and Restrictions for Lots 204 through 338, inclusive, Sunrise Addition, a subdivision in Sarpy County, Nebraska filed for record in the Office of the Register of Deeds of Sarpy County, Nebraska on February 17, 2000 as instrument number 2000-003496 (the "Phase IV Declaration"), which governs Lots 204 through 338, inclusive, in Sunrise Addition, a subdivision as surveyed, platted, and recorded in Sarpy County, Nebraska; and

WHEREAS, pursuant to the terms and conditions of the introductory paragraphs of the Phase IV Declaration, the undersigned Declarant reserved the right to amend the Phase IV Declaration; and

WHEREAS, the undersigned Declarant is desirous of subjecting all of the real property described and governed by the Phase II Declaration, the Phase III Declaration, and the Phase IV Declaration (the "Properties") to the easements, restrictions, covenants, and conditions for use set forth in this Amended and Restated Declaration of Covenants, Conditions, and Restrictions for the purpose of protecting the value and desirability of the Properties; and

WHEREAS, pursuant to the terms and conditions of the introductory paragraphs of the Phase II Declaration, the Phase III Declaration, and the Phase IV Declaration, the undersigned Declarant is desirous of amending such documents in their entirety, it being the intention of the undersigned Declarant that the Phase II Declaration, the Phase III Declaration, and the Phase IV Declaration shall be and hereby are superseded and replaced in their entirety by this Amended and Restated Declaration of Covenants, Conditions, and Restrictions (the "Restated Declaration").

NOW THEREFORE, Declarant hereby declares that all of the Properties shall be held, sold and conveyed subject to the following easements, restrictions, covenants and conditions which are for the purpose of protecting the value and desirability of, and which shall run with the real property above described and shall be binding on all parties having any right, title or interest in the Properties or any part thereof, their heirs, successors and assigns, and shall inure to the benefit of each owner thereof for a period of twenty-five (25) years from the date of filing this Declaration, at which time this Declaration shall be automatically extended for successive periods of ten (10) years unless, by written agreement of two-thirds (2/3) majority of the then owners of the Lots, it is agreed to change

2007-227212

said covenants in whole or in part, said agreement to be executed and recorded in the manner provided by law for conveyance of real estate in the State of Nebraska. This Declaration may be amended by the Declarant, or any person, firm, corporation, partnership or entity designated in writing by the Declarant, in any manner it shall determine in its full and absolute discretion for a period of seven (7) years from January 1, 2002. After January 1, 2009, this Declaration may be amended by an instrument signed by not less than two-thirds (2/3) of the Owners, and such instrument must be properly recorded. The terms and provisions of Articles II and III hereof, dealing with the structure and activities of the Association, shall not become effective until directed in writing by the Declarant or at the end of seven (7) years from January 1, 2002, whichever, shall first occur.

# ARTICLE I.

## DEFINITIONS

<u>Section 1.</u> "Association" shall mean and refer to Sunrise Addition Home Owners Association, its successors and assigns.

<u>Section 2.</u> "By-Laws" shall mean the By-Laws adopted by the Association as they may exist as amended from time to time.

<u>Section 3.</u> "Committee" shall mean and refer to an architectural control committee composed of three (3) or more representatives appointed by the Declarant or a majority of the owners, as provided in Article IV hereof.

Section 4. "Common Facilities" may include parks (public or otherwise); dedicated and nondedicated roads, paths, ways and green areas; signs; and the entrances for Sunrise Addition.

<u>Section 5.</u> "Declarant" shall mean and refer to Benchmark Homes, Inc., a Nebraska corporation, and its successors and assigns, if such successors or assigns should acquire more than ten undeveloped Lots from the Declarant for the purpose of development.

<u>Section 6.</u> "Lot" shall mean and refer to any platted lot shown upon any recorded subdivision map of any part of the Properties with the exception of any park area, and includes any improvements now or hereafter appurtenant to that real estate.

<u>Section 7.</u> "Owner" shall mean and refer to the record owner, whether one or more persons or entities, of a fee simple title to any lot which is a part of the Properties, including contract purchasers, but excluding those having such interest merely as security for the performance of an obligation.

2002-227210

Section 8. "Properties" shall mean and refer to those lots described in the foregoing "WHEREAS" clause, and such additions thereto as may hereafter be made subject to these Declarations.

### ARTICLE II.

# MEMBERSHIP AND VOTING RIGHTS

Section 1. Every owner of a Lot which is subject to assessment by the Association, as provided for in Article III hereof, shall be a member of the Association. Membership shall be appurtenant to and may not be separated from ownership of any Lot which is subject to assessment. Membership of any Owner shall terminate upon conveyance of the interest of such person in a Lot to a new Owner.

Section 2. The Association shall have two classes of voting membership consisting of the following:

<u>Class A</u>. Class A members shall be all Owners with the exception of the Declarant and shall be entitled to one vote for each lot owned. When more than one person owns an interest in any Lot, all such persons shall be members. The vote for such Lot shall be exercised as they among themselves determine, but in no event shall more than one vote be cast by Class A members with respect to any Lot.

<u>Class B</u>. Class B member(s) shall be the Declarant and shall be entitled to three (3) votes for each Lot owned. The Class B membership shall cease and be converted to Class A membership on the happening of any of the following events, whichever occurs earlier:

a. When the total votes outstanding in the Class A membership equal eighty percent (80%) of the total votes outstanding for both classes of membership, or

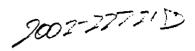
b. Ten (10) years after the date of filing of this Declaration, or

c. The written direction of Declarant.

## ARTICLE III.

#### COVENANT FOR ASSESSMENTS

Section 1. Creation of the Lien and Personal Obligation of Assessments. The Declarant, for each lot owned within the Properties, hereby covenants, and each Owner of any Lot by



acceptance of an instrument of conveyance thereof, whether by deed, lease, land contract or otherwise, and whether or not it shall be so expressed in such instrument of conveyance, is deemed to covenant and agrees to pay to the Association: (1) annual assessments or charges, and (2) special assessments for capital improvements, such assessments to be established and collected as hereinafter provided. The annual and special assessments, together with interest from the due date at the rate of twelve percent (12%) per annum, and such reasonable late fees as shall be set by the Board of Directors from time to time, shall be a charge on the land and shall be a continuing lien upon the property against which each such assessment is made. Each such assessment, together with interest and late fees, shall also be the personal obligation of the person who was the owner of such property at the time when the assessment fell due. The personal obligation for delinquent assessments shall not pass to an Owner's successors in title unless expressly assumed by them.

Section 2. Purpose of Assessments. The Assessments levied by the Association shall be used exclusively to promote the residential and recreational purposes, health, safety and welfare of the Owners and their respective licensees and invitees and for the improvement and maintenance of the Common Facilities. The annual assessments may be used, among other things, to pay the costs of operating and maintaining the Common Facilities; general public liability and hazard insurance, director's liability insurance, workman's compensation insurance, and other appropriate types of insurance; upkeep and maintenance of the park areas; landscaping and landscaping maintenance; wages; payroll taxes, license and permit fees; security; professional services; repairs; replacement; maintenance supplies; and such other items as may be determined by the Board of Directors for the promotion of the purposes of the Association. The Association shall have the obligation to maintain the landscaping and signage for the common entryway to the Properties, in generally good and neat condition.

Section 3. Determination of Amount of Annual Assessments and Time for Making Such Determination. At least fifty (50) days before the beginning of the Association's fiscal year, the Board of Directors shall adopt an annual budget by estimating the amount of money necessary to make payment of all estimated expenses growing out of or connected with those items described in Section 2 for the purpose of assessments. Within thirty (30) days after making the budget, the Board of Directors shall provide a summary of the budget to all Owners and shall set a date for the annual meeting of the members at which the ratification of the budget shall be considered and voted on. In the event the proposed budget is rejected at the annual meeting, the annual budget last ratified by the Owners shall be continued until such time as the Owners ratify a subsequent budget proposed by the Board of Directors. Promptly upon ratification of the budget for the ensuing year, the Board of Directors shall determine the amount of the annual assessment to be levied against each Lot and shall give written notice to each Owner of the amount of the annual assessment. The omission or failure to fix the assessment or deliver or mail a statement for any period shall not be deemed a waiver, modification or release of Owners to pay the same. In determining the amount of the annual assessment to be paid by the Owners, consideration shall be given to all sources of income of the Association other than the annual assessments. As long as there is a Class B membership, the procedure for budgets, annual assessments and special assessments shall be waived and no

2002-22721F

assessments shall be levied; and Declarant shall be responsible for operating and maintaining the common entrance.

Section 4. Special Assessments. In addition to the annual assessments authorized above, the Association may levy, in any assessment year, a special assessment applicable to that year only, for the purpose of defraying, in whole or in part, the cost of any construction, reconstruction, repair or replacement of a capital improvement upon the Common Facilities, including fixtures and personal property related thereto, or the amount by which the Board of Directors estimate that actual costs, expenses and liabilities of the Association, will exceed those budgeted for the fiscal year, provided that any assessment shall have the assent of two-thirds (2/3) of the votes of the members who are voting in person or by proxy at a meeting duly called for this purpose.

Section 5. Uniform Rate of Assessment. Both annual and special assessments must be fixed at a uniform rate for all Lots.

Section 6. Date of Commencement of Annual Assessment: Due Dates. The annual assessments provided for herein shall commence as to all Lots at such time and in such amount as may be determined by the Board of Directors. Thereafter, the Board of Directors shall fix the amount of the annual assessment in the manner provided in Section 3 and the assessment year shall be deemed to begin on January 1 of one year and end on December 31 of the same year. Assessments may be collected on whatever basis is deemed to be reasonable by the Board of Directors, but in no event less often than annually. The Association shall, upon demand, and for a reasonable charge, furnish a certificate signed by an officer of the Association setting forth whether the assessments on a specified Lot have been paid. A properly executed certificate of the Association as to the status of assessments on a Lot is binding upon the Association as of the date of its issuance.

Section 7. Effect of Non-Payment of Assessments: Remedies of the Association. Any assessment, or part thereof, not paid within ten (10) days after the due date shall also bear an additional assessment equal to one-fifth (1/5) of the amount of the unpaid assessment. The Association may bring an action at law against the Owner personally obligated to pay any delinquent assessment, or may foreclose the lien against the Owner's Lot in the same manner as mortgages or other liens against real property are enforceable in the State of Nebraska at the time such lien arises. No Owner may waive or otherwise escape liability for the assessments provided for herein by abandonment of the Owner's Lot.

Section 8. Subordination of the Lien to Mortgages. The lien of the assessments provided for herein shall be subordinate to the lien of any first mortgage. Sale or transfer of any Lot shall not affect the assessment lien. However, the sale or transfer of any Lot pursuant to mortgage foreclosure or any proceeding in lieu thereof, shall extinguish the lien of such assessment as to payments which became due prior to such sale or transfer. No sale or transfer shall release such Lot from liability for any assessments thereafter becoming due or from the lien thereof.

2002-22721F

### ARTICLE IV.

# ARCHITECTURAL CONTROL

Section 1. No dwelling; building; fence, other than fences constructed by Declarant; wall; pathway; driveway; patio; patio cover or enclosure; deck; rock garden; treehouse; swimming pool; tennis court; dog house; flag pole; solar heating or cooling collecting panels, device or equipment; satellite receiving dish (18 inches or more in diameter); or other external improvement, above or below the surface of the ground (herein all referred to as any "Improvement") shall be constructed, erected, placed, planted, altered, or otherwise maintained or permitted to remain on any Lot, nor shall any grading, excavation, or tree removal be commenced without express prior written approval of the Declarant. Any dog runs must be fully enclosed with fences in the rear yard only and with prior written approval of the Declarant.

<u>Section 2.</u> The Declarant shall consider general appearance, exterior color or colors, architectural character, harmony of external design and location in relation to surroundings, topography, location within the Lot boundary lines, quality of construction, size and suitability for residential purposes as part of its review procedure. Only exterior colors of certain earthtone hues will be acceptable. In this regard, Declarant intends that the Lots shall form a developed residential community with homes constructed of high quality materials consistent with this Declaration. The Declarant specifically reserves the right to deny permission to construct or place any of the Improvements which it determines will not conform to the general character, plan and outline for the development of the Lots.

Section 3. Documents submitted for approval shall be clear, concise, complete, consistent and legible. All drawings shall be to scale. Samples of materials to be included in the Improvement may be required of the applicant at the discretion of the Declarant. Each applicant shall submit to the Declarant the following documents, materials, designs and/or plans (herein collectively referred to as the "plans").

a. Site plan indicating specific improvement and indicating Lot number, street address, grading, location of the structure proposed for the Lot, surface drainage and sidewalks.

b. Complete construction plans, including but not limited to, basement and upper floor plans, floor areas of each level, wall sections, stair and fireplace sections, exterior elevations clearly indicating flues or chimneys, type and extent of siding, roofing, other faces and/or veneer materials, exterior color or colors and landscaping plans.

c. Concurrent with submission of the plans, Owner shall notify the Declarant of the Owner's mailing address.

2002-77721G

<u>Section 4.</u> Written notice of any approval of a proposed Improvement shall be mailed to the owner at the address specified by the owner upon submission of the plans or hand delivered. Such notice shall be mailed or delivered within thirty (30) days after the date of submission of the plans. If written notice of approval is not mailed or delivered within such period, the proposed Improvement shall be deemed refused by the Declarant.

Section 5. After January 1, 2009, or such earlier date designated by the Declarant, all privileges, rights, powers and authority under this Article shall be exercised by and vested in a Committee to be selected by the Association. If such a Committee has not been selected at that time or at any later time, the requirements of this Article shall not be applicable during the period when such Committee is not operating.

# ARTICLE V.

# GENERAL RESTRICTIONS

<u>Section 1.</u> Residential Purposes Only. Each Lot shall be used exclusively for single-family residential purposes, except for such Lots or parts thereof as may hereafter be conveyed or dedicated by Declarant, or its successors or assigns, for use in connection with a Common Facility, or as a church, school, park, or for other non-profit use. Provided, however, this prohibition shall not apply:

a. To any building or structure that is to be used exclusively by a public utility company in connection with the furnishing of public utility services to the Properties; or

b. To any portion of a building used by Declarant, its licensees or assigns, for a manager's office or a sales office.

Section 2. Fences, Etc. No fence shall be erected or permitted to remain in front of the minimum building setback line applicable to any Lot on the Properties. No hedges or mass planted shrubs shall be permitted more than ten (10) feet in front of the front building line. No fences or walls shall exceed a height of six (6) feet. All produce or vegetable gardens shall be maintained only in rear yards. No external television or radio antenna or satellite receiving dish (except as provided for miniature dishes under Article IV) shall hereafter be erected on or about any of the building sites or Lots within the Properties. No clothesline or clothes hangers may be constructed or used unless completely concealed within enclosed patio areas. No swimming pool shall be permitted which extends more than one (1) foot above ground level. No storage shed or playhouse shall be permitted on any Lot.

<u>Section 3.</u> <u>Temporary Structure</u>. No trailer, basement, tent, shack, garage, barn or other outbuilding shall at any time be used for human habitation, temporarily or permanently, nor shall any structure of a temporary character be used for human habitation. Provided, however, nothing contained herein shall restrict Declarant or its assigns from locating, constructing or moving a

2002-7772141

. . . .

temporary real estate and/or construction office on any building site in the Properties to be used during the period of construction on and sale of the Lots within the Properties. Declarant or its assigns may also erect and maintain model homes for sales purposes, and rental and lease purposes, and may operate such office or offices therein for so long as it deems necessary for the purpose of selling, renting or leasing the Properties.

Section 4. Livestock and Poultry Prohibited. No stable or other shelter for any animal, livestock, fowl or poultry shall be erected, altered, placed or permitted to remain on any Lot except that a doghouse shall be permitted provided the construction plans and specifications and the location of the proposed structure have first been approved in writing by the Declarant or the Committee. Dog runs and dog houses shall be placed at the rear of the building, concealed from public view. No animals, livestock, fowl or poultry of any kind shall be raised, bred or kept on any Lot, except that no more than two dogs, cats or other household pets maintained within the dwellings may be kept, provided that they are not kept, bred or maintained for any commercial purposes.

Section 5. Billboards and Nuisances Prohibited. No sign, picture, banner, poster or other object of any kind shall be erected, placed, displayed to the public view, or permitted to remain on any Lot except one (1) sign per Lot consisting of not more than six (6) square feet advertising a lot as "For Sale"; nor shall the premises be used in any way for any purpose which may endanger the health or unreasonably disturb the owner or owners of any Lot or any resident thereof. Further, no business activities of any kind whatsoever shall be conducted on any Lot. Provided, however, the foregoing paragraph shall not apply to the business activities, signs and billboards or the construction and maintenance of buildings, if any, by Declarant, its agents or assigns, during the construction and sale of the Lots.

Section 6. Noxious Activity. No noxious or offensive activity shall occur on the Properties, nor shall any trash, ashes or other refuse be thrown, placed or dumped upon any vacant building site, nor shall anything ever be done which may be or become an annoyance or nuisance to the neighborhood. Any exterior lighting installed on any Lot shall either be indirect or of such controlled focus and intensity as not to disturb the residence of any adjacent property.

Section 7. Trash Incinerators. No incinerator or trash burner shall be permitted on any Lot unless the same is incorporated into the dwelling and not exposed to view from the outside of the dwelling. No garbage, trash can, container or fuel tank shall be permitted to remain outside of any dwelling, except for pick-up purposes. During the period of construction, however, there may be occasions when it will be necessary to use temporary propane tanks until gas has been installed in the subdivision, and the temporary installation of these propane tanks is specifically allowed. No garden, lawn or maintenance equipment of any kind whatsoever shall be stored or permitted to remain outside of any dwelling except when in actual use unless completely screened from view from every street and from all other Lots in the Properties. No garbage, refuse, rubbish or cutting shall be deposited on any street, road or Lot.

7002-22721I

Section 8. General Building Restrictions. All Lots within the Properties shall be used only for detached single family residences, and no more than one single family dwelling with garage attached shall be erected, altered, placed or permitted to remain on any one of said Lots. All telephone, electric power or other utility service from property line to the residences shall be underground. A dwelling on which construction has begun must be completed within one (1) year from the date the foundation was dug for said dwelling. No excavation dirt shall be spread across any Lot in such a fashion as to materially change the contour or drainage of any Lot. No dwelling shall exceed two and one-half ( $2\frac{1}{2}$ ) stories in height. All homes constructed on said Lots must have at least two-car garages. All homes must have a minimum building setback from the closest part of the building to front lot line of at least twenty-five (25) feet. All exposed foundations of each improved Lot facing the public or private street (front) shall be faced with brick, stone or a comparable substance approved by Declarant, and all other foundations shall be painted to harmonize with the exterior of the building.

Section 9. Maintenance of Vegetation and Equipment. Any exterior air conditioning condenser unit shall be placed in the rear yard or any side yards. No grass, weeds or other vegetation will be grown or otherwise permitted to commence or continue, and no dangerous, diseased or otherwise objectionable shrubs or trees will be maintained on any Lot so as to constitute an actual or potential public nuisance, create a hazard or undesirable proliferation, or detract from a neat and trim appearance. Vacant Lots shall not be used for dumping of earth or any waste materials, and no vegetation on vacant Lots shall be allowed to reach a height in excess of twenty-four (24) inches.

Section 10. Vehicles, Trailers and Equipment. No repair of any boats, automobiles, motorcycles, trucks, campers or similar vehicles requiring a continuous time period in excess of forty-eight (48) hours shall be permitted on any Lot at any time; nor shall vehicles offensive to the neighborhood be visibly stored, parked or abandoned on any Lot. No unused building material, junk or rubbish shall be left exposed on the Lot except during actual building operations, and then only in as neat and inconspicuous a manner as possible. No boat, camper, trailer, auto-drawn or mounted trailer of any kind, mobile home, truck, aircraft, camper truck or similar chattel shall be maintained or stored on any part of a Lot (other than in an enclosed structure) for more than twenty (20) days within a calendar year. No motor vehicle may be parked or stored outside on any Lot, except vehicles driven on a regular basis by the occupants of the dwelling located on such Lot. No grading or excavating equipment, tractors or semi-tractors/trailers shall be stored, parked, kept or maintained in any yards, driveways or streets. However, this Section 10 shall not apply to trucks, tractors or commercial vehicles which are necessary for the construction of residential dwellings during their period of construction.

#### ARTICLE VI.

### **GENERAL PROVISIONS**

Section 1. Enforcement. The Declarant, or any Owner, shall have the right to enforce by any proceeding at law or in equity all restrictions, conditions, covenants, reservations, liens and

2002-27721 7

charges now or hereafter imposed by the provisions of this Declaration. Failure by the Declarant or by any Owner to enforce any covenants or restrictions herein contained shall in no event be deemed a waiver of the right to do so thereafter.

<u>Section 2.</u> <u>Severability</u>. Invalidation of any one of these covenants or restrictions by judgment or court order shall in no way affect any other provisions which shall remain in full force and effect.

<u>Section 3.</u> <u>Annexation</u>. Additional phases of Sunrise Addition subdivision will become subject to this Declaration as they are platted and recorded. Declarant may file a statement with the Register of Deeds of Sarpy County confirming that the additional phases are subject to this Declaration, and no further action need be taken to accomplish such purpose. Additional real property and Common Facilities beyond Sunrise Addition may be annexed to the Properties with the consent of two-thirds (2/3) of the Owners.

<u>Section 4.</u> <u>Rules and Regulations</u>. The Board of Directors shall have the right to promulgate rules and regulations for the use of the Common Facilities which may be enforced in the manner provided in the By-Laws; provided, however, that no such rule or regulation shall be effective unless and until it has been approved at a meeting of the members.

Section 5. Dissolution. The Association may be dissolved with the assent given in writing and signed by not less than two-thirds of the Owners. Upon dissolution, other than incident to a merger or consolidation, and after payment of any obligations of the Association, the assets of the Association shall be dedicated to an appropriate public agency or other nonprofit corporation for use for purposes similar to those for which this association was created. In the event that such dedication is refused acceptance, such assets shall be granted, conveyed and assigned to any nonprofit corporation, association or trust to be devoted to such similar purpose.